Discussion started: 15 October 2018 © Author(s) 2018. CC BY 4.0 License.





The Ogooue Fan (Gabon): a modern example of deep-sea system on a complex sea-floor topography

3

- 4 Salomé Mignard, University of Bordeaux, UMR CNRS 5805 EPOC.
- 5 Thierry Mulder, University of Bordeaux, UMR CNRS 5805 EPOC
- 6 Philippe Martinez, University of Bordeaux, UMR CNRS 5805 EPOC
- 7 Thierry Garlan, SHOM

8

9 Abstract. The Ogooue deep-sea Fan located in the northeastern part of the Gulf of Guinea expands over more than 550 km 10 westwards of the Gabonese shelf and passes through the Cameroun volcanic line. Here are presented the first study of 11 acoustic data (multibeam echosounder and 3.5 kHz seismic data) and piston cores covering the deep-sea part of this West 12 African system. This study led to the construction of the sedimentary processes map of this area. The overall system 13 corresponds to a well-developed mud-sand rich deep-sea fan, fed by the Ogooue River 'sedimentary load. This system 14 presents the typical morphological elements of clastic slope apron: tributary canyons, distributary channel-levees systems 15 and lobes elements. However, variations on the slope gradient cumulated with the presence of numerous seamounts, 16 including volcanic islands and mud volcanoes, led to a more complex fan architecture and sedimentary facies distribution. 17 In particular, turbidity currents derived from the Gabonese shelf deposit across several interconnected sedimentary sub-18 basins located on the low gradient segments of the margin. The repeated spill-overs of the most energetic turbidite flows 19 have notably led to the incision of a large distal valley connecting an intermediate sedimentary basin to the more distal lobe area. The sedimentary facies repartition over the fan indicates that pelagic to hemipelagic sedimentation is dominant 20 21 across the area. Distribution and thickness of turbidite sand beds is highly variable along the system, however turbidite sands preferentially deposit in the bottom of channel-levee systems and on the most proximal depositional areas. The most 22. 23 distal depocenters receive only the upper parts of the flows, which are composed of fine-grained sediments. The Ogooue 24 deep-sea system is predominantly active during periods of low sea-level because canyon heads are separated from terrestrial 25 sediment sources by the broad shelf. However, the northern part of this system appears active during sea-level highstands. This feature is one deeply incised canyon, the Cape Lopez canyon, located on a narrower part of the continental shelf has 26 27 a different behaviour and receives sediments transported by the longshore drift.

28 29

Keywords: Ogooue Fan, Gulf of Guinea, complex seafloor morphology, turbidity currents, sedimentary processes

30 31

32 33

34

35

Manuscript under review for journal Solid Earth

Discussion started: 15 October 2018 © Author(s) 2018. CC BY 4.0 License.



37

59

60



1 Introduction

38 The Ogooue Fan is a turbidite system that develops along the central part of the Gabonese margin. Since the Neogene, the 39 West African margin has recorded deep clastic sedimentation forming vast and thick turbidite systems fed by the 40 denudation of the African continent. These deep-sea fans are localized at the outlet of the main rivers, such as the Niger, 41 Congo, Ogooue or Orange River (Anka et al., 2009; Mougamba, 1999; Séranne and Anka, 2005). Due to the presence of 42 important petroleum resources in late Cretaceous and early Tertiary clastic reservoir formations fed by Albian to Turonian 43 source rocks, the geology of the equatorial West African margin province has been widely studied since the early 70's 44 (Brownfield and Charpentier, 2006). Simultaneously, studies of the recent sediment dispersal pattern along this margin 45 have been initiated (Heezen et al., 1964; Weering and Iperen, 1984). These studies of recent and still active systems offers 46 the possibility to observe the continuity between the different features of deep-sea turbidite systems but also to understand 47 the processes and constraints that govern the construction of such sedimentary systems and the facies distribution. 48 Such studies have benefited from the improvement of acquisition tools such as multibeam echosounding and very-high 49 resolution seismic but also from increased frequency of oceanographic cruises allowing to obtain a better cover on the 50 seafloor. In the Gulf of Guinea, many studies focused on the recent Niger (Deptuck et al., 2007, 2003) and the Congo 51 systems (Babonneau et al., 2002; Droz et al., 2003, 1996). On the contrary, the Quaternary sediments of the Gabon passive 52 margin have been relatively poorly studied and the Ogooue deep-sea turbidite system, resulting from the sediment 53 discharge of the Ogooue River, remained for long uninvestigated especially in its deepest parts (Bourgoin et al., 1963; 54 Giresse, 1969; Giresse and Odin, 1973). 55 The survey of the area by the SHOM in 2005 and 2010, thanks to the OpticCongo and MOCOSED cruises, provided the 56 first dataset on the Ogooue deep-sea turbidite system, from the continental shelf to the abyssal plain. In this paper, we 57 present the first study of the deep-sea Ogooue turbidite system that allows to provide the overall fan morphology as well 58 as its subdivisions but also to understand the sedimentary processes which are involved in the development of the observed

sedimentary structures. This study provides an opportunity to investigate a modern deep-sea fan which construction appears

largely controlled by bathymetric constrains and by palaeoenvironmental evolution of the West African margin.

Discussion started: 15 October 2018 © Author(s) 2018. CC BY 4.0 License.





61 2 Geological setting

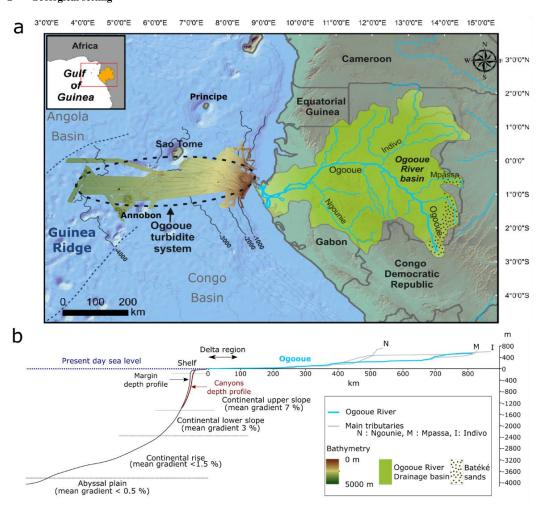


Fig. 1: a) The Ogooue sedimentary system from source (river and drainage basin) to sink (Quaternary turbidite system). b) Channel depth profile of the Ogooue River (blue) and its main tributaries (grey) and mean depth profile along the Gabonese margin.

The Ogooue Fan is located in the northeastern part of the Gulf of Guinea on the Gabonese continental slope. The system develops on the Guinea Ridge, which separates the two deep Congo and Angola basins. This region is notably characterized by the presence of several volcanic islands belonging to the Cameroon volcanic line (Fig. 1a). The development of the Ogooue Fan started during the Late Cretaceous post-rift phase and followed the deposition of a thick Aptian evaporitic formation which created salt-related deformations of the margin sediments (Cameron and White, 1999; Mougamba, 1999; Séranne and Anka, 2005; Wonham et al., 2000). The quaternary Ogooue Fan extends westwards over 550 km through the Cameroon volcanic line. Overall, the modern slope profile is concave upward, similar to that of many other passive margins. The mean slope gradient evolves from 12% on the very upper slope to < 0.5 % in the abyssal plain (Fig. 1b). The Gabonese continental shelf, which is relatively narrow, can be divided into two sub-parts: the south Gabon margin

Discussion started: 15 October 2018 © Author(s) 2018. CC BY 4.0 License.





75 presenting a SE-NW orientation and the north Gabon margin presenting a SW-NE orientation. The inflection point of the 76 shelf is located at 1°00 S. The South part of the margin is characterized by the presence of numerous parallel straight gullies 77 oriented perpendicular to the slope (Lonergan et al., 2013; Séranne and Abeigne, 1999). On the north Gabon margin, the 78 area located between 1°00 S and the Mandji Island is incised by several canyons that belong to the modern Ogooue turbidite 79 system (Fig. 2a). North of the Mandji Island, the seabed reveals numerous random pockmarks as well as sinuous pockmarks 80 trains. These features are interpreted as the results of fluid migration from shallow buried channels (Gay et al., 2003; Pilcher 81 and Argent, 2007). 82 The Ogooue turbidite system is supplied by the sedimentary load of the Ogooue River, which is third largest African freshwater source in the Atlantic Ocean. Despite the relatively small size of the Ogooue River basin (215,000 km²), the 83 84 river mean annual discharge reaches 4,700 m³/s due to the wet equatorial climate prevailing on the drainage basin (Lerique 85 et al., 1983; Mahé et al., 1990). The Ogooue River flows on a low slope gradient in a drainage basin where very thick 86 lateritic soils develop over the Congo craton and Proterozoic orogenic belts (Séranne et al., 2008). The estuary area includes 87 several lakes (Fig. 1b) (Lerique et al., 1983). These features contribute to the mainly muddy composition of the particle load of the Ogooue River that is estimated between 1 and 10 M t/yr (Syvitski et al., 2005). The limited portion of sand 88 89 particles in the river originates mainly from the erosion of the poorly lithified Batéké Sands located on a 550-750 m-high 90 perched plateau that forms the easternmost boundary of the Ogooue watershed (Séranne et al., 2008) (Fig. 1a). On the 91 shelf, recent fluviatile deposits consist of fine-grained sediments deposited at the mouth of the Ogooue River (Giresse and 92 Odin, 1973). The wave regime along the Gabonese coast causes sediments to be transported northward. Sedimentary 93 transport linked to longshore drift ranges between 300,000 m³/yr and 400,000 m³/yr (Bourgoin et al., 1963) and is 94 responsible for the formation of the Mandji Island, a sandy spit of 50 km long located on the northern end of the Ogooue 95 Delta (Fig. 2a). Except for the Cape Lopez canyon, located just west of the Mandji Island and which head reaches only 96 5 m water depth (Biscara et al., 2013), the Ogooue turbidite system is disconnected from the Ogooue delta during the 97 present-day high sea-level.

Discussion started: 15 October 2018 © Author(s) 2018. CC BY 4.0 License.





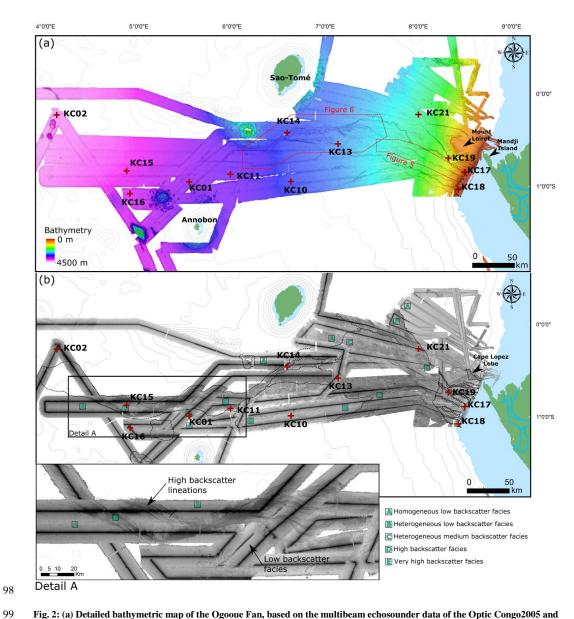


Fig. 2: (a) Detailed bathymetric map of the Ogooue Fan, based on the multibeam echosounder data of the Optic Congo2005 and MOCOSED2010 surveys. (b) Acoustic imagery of the Ogooue Fan (high backscatter: dark tones; low backscatter: light tones). Detail A: close-up of the deepest part of the Ogooue Fan. Red crosses: location of the studied cores.

103

100

101

Discussion started: 15 October 2018 © Author(s) 2018. CC BY 4.0 License.



104



3 Material and method

105 The bathymetry and acoustic imagery of the studied area result from the multibeam echosounder (Seabat 7150) surveys conducted onboard the R/V "Pourquoi Pas?" and "Beautemps-Beaupré" during the MOCOSED 2010 and OpticCongo 106 107 2005 cruises (Guillou, 2010; Mouscardes, 2005) (Fig. 2a). The multibeam backscatter data (Fig. 2b) has been used to 108 characterize the distribution of sedimentary facies along the margin. Changes in the backscatter values correspond to 109 variations of the nature, the texture and the state of sediments and/or the sea-bed morphology (Hanquiez et al., 2007; 110 Unterseh, 1999). On the multibeam echosounder images, lighter areas indicate low acoustic backscatter and darker areas 111 indicate high backscatter. Five main backscatter types are identified on the basis of backscatter values and homogeneity 112 (Fig. 2b). Facies A is a homogeneous low backscatter facies, Facies B is a low backscatter heterogeneous facies, facies C 113 is a medium backscatter facies characterized by the presence of numerous higher backscatter patches. Facies D and E and 114 respectively high and very high backscatter facies. High backscatter lineations are present within facies D. 115 4,500 km of 3.5 kHz seismic lines were collected in the area of the Ogooue Fan during the MOCOSED 2010 cruise and 116 470 km during the Optic Congo 2005 cruise. These data were used to analyze the near-surface deposits. The dataset covers 117 the shelf edge, the slope and the abyssal plain. In this study, the 3.5 kHz echofacies has been classified according to 118 Damuth's methodology (Damuth, 1980, 1975; Damuth and Hayes, 1977) based on acoustic penetration and continuity of 119 bottom and sub-bottom reflection horizons, micro-topography of the seafloor, and presence of internal structures. 120 The twelve Küllenberg cores presented here were collected during the cruise MOCOSED 2010. Five of these cores have 121 already been presented in (Mignard et al., 2017) (Table 1). Visual descriptions of the cores distinguished the dominant 122 grain size (clay, silty clay, silt, and fine sand) and vertical successions of sedimentary facies. Thin slabs were collected for 123 each split core section and X-ray radiographed using a SCOPIX digital X-ray imaging system (Migeon et al., 1998). 124 Subsamples were regularly taken in order to measure carbonate content using a gasometric calcimeter and grain size using 125 a Malvern Mastersizer S. The stratigraphic framework is based on the previous work of (Mignard et al., 2017)), new AMS ¹⁴C dating and facies correlation to determine the boundary between Marine Isotopic Stage 1 (MIS1) and Marine Isotopic 126 Stage 2 (MIS2). Indeed, the transition from MIS2 to MIS1 is in the south-west Atlantic is marked by an abrupt increase in 127 128 carbonate content (Jansen et al., 1984; Olausson, 1984; Volat et al., 1980; Zachariasse et al., 1984). This feature is recorded 129 in all the deepest cores of this study (Fig. 3).

130131132

133134135

136 137

138 139

140 141

Solid Earth Discuss., https://doi.org/10.5194/se-2018-99 Manuscript under review for journal Solid Earth Discussion started: 15 October 2018

Discussion started: 15 October 2018 © Author(s) 2018. CC BY 4.0 License.





144 Table 1: Core characteristics.

Core	Depth (m)	Latitude	Longitude	Length (m)
KC01	3504	00°57,010′ S	005°31,806′ E	12,96
KC02	4109	00°13,525′ S	004°07,620′ E	12,76
KC10	3148	00°56,666' S	006°39,809' E	11,54
KC11	3372	00°52,008° S	006°00,008° E	9,92
KC13	2852	00°32,508' S	007°08,589° E	7,62
KC14	3140	00°25,010' S	006°36,006' E	11,34
KC15	3850	00°49,996' S	004°50,009° E	12,01
KC16	3738	01°05,003′ S	004°52,010' E	11,48
KC17	565	00°51,188' S	008°29,377' E	8,20
KC18	366	01°01,940' S	008°25,409' E	7,99
KC19	1610	00°41,593′ S	008°18,592' E	10,03
KC21	2347	00°13,004' S	008°00,011' E	11,81



148

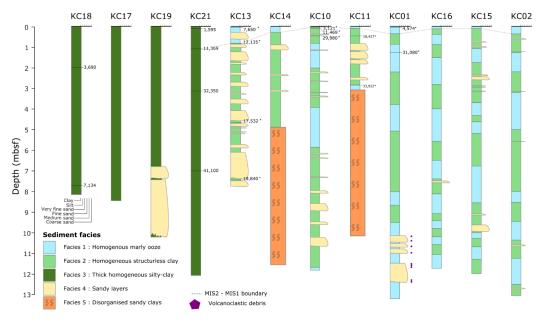


Fig. 3: Sedimentological core logs from the Ogooue Fan, showing grain-size variation, lithology and bed thickness (location of cores are presented in Fig. 2). Ages are from 14 C dating (dates with a star are from (Mignard et al., 2017).

151152

Manuscript under review for journal Solid Earth

Discussion started: 15 October 2018 © Author(s) 2018. CC BY 4.0 License.





153 4 Results

4.1 Sedimentary facies

- 155 The classification in five sedimentary facies used here is based on photography and X-ray imagery; grain size analyses and
- 156 CaCO₃ content (Fig. 3). Interpretation of these facies is based on the comparison with previous sedimentary facies
- 157 classifications such as (Normark and Damuth, 1997; Pickering et al., 1986; Stow and Piper, 1984).

158

- 159 Facies 1: Homogenous, structureless marly ooze. This facies is composed of structureless, light beige marly ooze with
- relatively high concentration in planktonic foraminifers. The mean grain size is around 15 μm and the CaCO₃ content
- 161 ranges between 40 and 60 %. This facies is interpreted as a pelagic drape deposits; it forms the modern seafloor of the
- deepest part of the Ogooue Fan and is observed in the majority of the cores top corresponding to the MIS 1 interval.
- 163 Facies 2: Homogenous, structureless clay: Facies 2 consists of dark brown clay. The mean grain size is less than 15 µm
- and the CaCO₃ content is less than 30 %. This facies has been interpreted as hemipelagic drape deposits.
- 165 Facies 3: Thick, homogeneous silty-clay: Facies 3 consists of very thick homogeneous dark silt-clay layers containing less
- than 10% of CaCO₃. This facies contains numerous quartz, micas and plant debris indicating a continental origin of the
- 167 sediments. It results from the deposition of the fine-grained suspended load coming from the Ogooue River and flowing
- down the slope or belonging to the upper term of turbidite gravity flows.
- 169 Facies 4: Silty to sandy layers: Facies 4 consists of fine to medium sand beds with a thickness up to several meters. They
- 170 display a variety of bedding structures: normally-graded or massive. The composition varies from terrigenous (quartz and
- 171 mica) to biogenic (foraminifera), some sequences are highly enriched in organic debris (Mignard et al., 2017). They are
- interpreted as being deposited by turbidity currents initiated on the Gabonese continental shelf. Four sequences samples in
- 173 core KC01 present a high concentration of volcaniclastic debris, such particles are completely absent of all the other
- sequences (Fig. 3). This specific composition and the location of the core suggests that these sequences originate from the
- 175 close Annobon volcanic island.
- 176 Facies 5: Disorganized sandy clays: Facies 5 consists of thick intervals of deformed or chaotic clay with deformed or
- 177 folded silty to sandy layers. This facies is interpreted as resulting from mass transport deposits (slump or debris flow).

Discussion started: 15 October 2018 © Author(s) 2018. CC BY 4.0 License.





4.2 Fan morphology

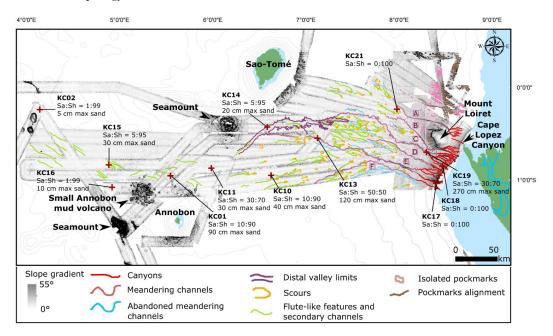


Fig. 4: Interpreted gradient-shaded map of the Ogooue Fan showing the main features of the turbidite system. A, B, C, D, E and F are the six main channels discussed in the text. The sand/shale ratio of the cores are shown (Sa:Sh) as well as the maximum sand-bed thickness in each core (max sand).

Analysis of the sub-surface data (bathymetry and acoustic imagery) reveals the different domains of the Ogooue sedimentary system and the different architectural features of the Ogooue Fan (Fig. 4).

The Gabon shelf is relatively narrow decreasing in width from 60 to 5 km toward the Mandji Island. The slope is characterized by two main topographic elements: (1) the presence of the Mount Loiret, an inactive submarine volcano just west of the Manji Island, which forms a bathymetric obstacle on the upper slope and (2) a ramp of several tributary canyons located south of the Mount Loiret. This ramp is composed of ten major canyons, which deeply incise the shelf, and ten thinner and shallower incisions, which do not reach the shelf break. The continental shelf and the slope present low backscatter values except for the canyons, which appear with very-high backscatter value.

The transition between the continental slope and the continental rise, between 1,200 and 1,500 m water depth, is marked by a decrease in the slope gradient from more than 4% to 1.5%. At this water depth, several canyons merge to form five meandering channels (B to F in Fig. 4). These channels appear with higher backscatter value than the surrounding seafloor (Fig. 2b). These highly sinuous and meandering subparallel channel-levees complexes extend down to 2,200 m water depth with a general course oriented toward the north-west (Fig. 5). At 2,200 m water depth, the southernmost channel (channel F in Fig. 4) deviates its path toward the south-west.

Discussion started: 15 October 2018 © Author(s) 2018. CC BY 4.0 License.





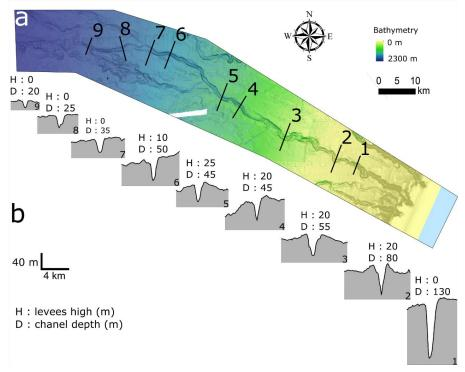


Fig. 5: Detailed Bathymetric map of channel D (location in Fig. 2) and serial bathymetric profiles showing the evolution of the channel-levees along the slope.

Downslope, on central part of the system, the seafloor located between 2,200 m and 2,500 m water depth, presents numerous erosional features like scours, lineations and secondary channels (Fig. 4). These erosional features appear on a very gentle slope area (0.6%) characterized by an heterogeneous medium backscatter facies (Fig. 2b). At 2,500 m water depth, just south of the Sao Tomé Island, the head of a large, 100 km-long, distal valley appears (Fig. 6). This valley can be divided in two parts of approximately equal length with two different orientations. The upper part of the valley is oriented E-W whereas the lower part is oriented NE-SW. This direction change is due to the presence of a rocky seamount located north of the valley and which deflects its course. The first half of the valley is up to 15 km wide with numerous erosional scars and terraces on its flanks. Its bottom, characterized by very high backscatter value, presents small internal erosion channels. Downstream, the valley becomes narrower with a "U" shape (Fig. 6, profile 5), its flanks appear regular with no scar of down-flank mass deposits. The depth of the valley decreases from 60 m in its central part to only 10 m near its mouth. The area located south of the distal valley is characterized by a heterogeneous low-backscatter facies. Some erosional features and secondary channels are present but scarce.

Solid Earth Discuss., https://doi.org/10.5194/se-2018-99 Manuscript under review for journal Solid Earth Discussion started: 15 October 2018

Discussion started: 15 October 2018 © Author(s) 2018. CC BY 4.0 License.





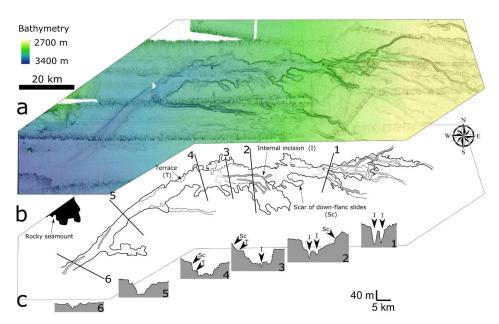


Fig. 6: (a) Shaded bathymetry of the distal valley of the Ogooue Fan between 2,700 and 3,400 m water depth; b) Interpretation of the main morphological features of the valley; c) Six transverse profiles of the distal valley extracted from the bathymetry data.

West of the distal valley outlet, the seafloor is very flat and shows only subtle morphological variations except for local seamounts (rocky mounts and mud volcanoes). Few channel-like, narrow elongated depressions (maximum 10 m deep) presenting high backscatter values can be identified. These lineations are restrained to a long tongue of high backscatter that develops at the mouth of the valley (Fig. 2b, Detail A). This tongue is globally oriented E-W at the exit of the distal valley and then deflects toward the NW at 3,700 m water depth, following the steepest slope.

North of mount Loiret, the upper slope presents a lower slope gradient compared to the south part and is characterized by

the presence of numerous linear pockmark trains on the upper part and random pockmarks fields on the lower part. These pockmarks have been previously described in (Pilcher and Argent, 2007). This whole area appears with a very low and homogeneous reflectivity. Trace of active sedimentation on this part of the margin is only visible in association with the Cape Lopez Canyon, which is the only canyon located north of the Mount Loiret. This canyon is associated with a small ponded lobe located just north of the Mount Loiret and referred as the Cape Lopez lobe (Biscara et al., 2011). This northern system is continued by Channel A which head is located in the vicinity of the Cape Lopez Lobe. At 2,200 m water depth,

Channel A ends and its mouth is associated on the backscatter map with a fan-shaped area of very-high reflectivity which


is associated with some secondary channels and erosional marks (Fig. 2b).





4.3 Echofacies analysis and distribution

235236



237

238

239

240

Fig. 7: Echofacies map of the Ogooue Fan. Each shade of grey represents a specific echofacies.

- Height main seismic facies have been discriminated on the profiles based on amplitude, frequency and geometry of the reflections (Fig. 7). They have been grouped into five main classes: (I) bedded, (II) bedded-rough, (III) rough, (IV) transparent and (V) hyperbolic. Although a few transitions between echofacies are sharp, most of them are gradual.
- The echofacies of the edge of the Gabonese shelf consists of rough echofacies III (Fig. 7). Core KC18 indicates that this area is dominated by fine-grained terrigenous sedimentation.

Discussion started: 15 October 2018 © Author(s) 2018. CC BY 4.0 License.



244

245

246

247

248

249

250

251

252

253

254

255

256

257

258

259

261

262

263

264

265

266

267

268

269

270271

272

273



North of the Mount Loiret, the continental slope presents bedded echofacies I which evolves into echofacies I' down isobath 1,500 m which corresponds to an increase of the slope gradient. Bedded echofacies are commonly associated with hemipelagic sedimentation or with the alternation of hemipelagic sediments with gravity flow deposits (Damuth, 1980, 1975; Loncke et al., 2009). The very low reflectivity of the area and the absence of any channel both suggest that only hemipelagic sedimentation occurs in this area. The wavy aspect of echofacies I' could be due to creeping. South of Mount Loiret, echofacies II and II' dominate on the continental slope. Despite the lack of sampling, the presence of semi-prolongated seismic reflectors can indicate the presence of coarse sediment. The echo-mapping of the continental rise reveals the presence of different facies. The central part, just upstream of the distal valley, is characterized by rough echofacies III that suggests the presence of coarse sediment. Some large channels are marked by hyperbolic facies certainly due to the irregular and steep seafloor. South of the distal valley, facies II dominates. Core KC10, collected in this area, indicates the alternation of clayey and sandy layer but with a predominance of fine-grained sediments (Fig. 3 Fig. 4). Echofacies IV is present in two main areas on the continental rise: they respectively form two lobe-shaped zones: one on the northern part, following the limits of the high-reflectivity area located at the mouth of channel A; the second in the southern part of the system in association with channel F. This echo-facies commonly corresponds to massive deposits without internal organization. Core KC21, collected in the northern area indicates homogeneous silty-clay sediments similar to those collected near the continental shelf.

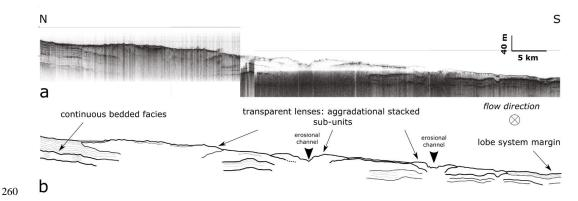


Fig. 8: a) Transverse 3.5 kHz seismic line and b) line drawing in the upper distal lobe area, see Fig. 7 for location of the line.

On the abyssal plain, the area of the elongated tongue noticeable on the backscatter data presents different echofacies. Based on the 3.5 kHz profiles, it can be subdivided into two main domains. The upstream part, at the outlet of the distal valley, is characterized by rough echo character but with a specific organization: multiple aggradational stacked transparent sub-units from 10 to 30 meters thick are visible on the seismic lines (Fig. 8). This organization is characteristic of sandy lobes deposits. Core KC11, collected in this environment, presents several relatively-thick sandy layers and a several meterthick disorganized sandy-clay sequence corresponding to slump deposit. The downstream part presents bedded-rough echofacies (II) associated with hyperbolic echofacies (V). Core KC15 shows mainly fine-grained sediments but recorded also several silty layers corresponding to the distalmost turbidite deposits.

On the edge of this tongue, high-penetration bedded facies (I) is dominant. The very continuous parallel bedding indicates hemipelagic sedimentation, which is confirmed by core KC16 and core KC02 both composed of alternating carbonate-rich and carbonate-poor clay sediments. Facies V' forms some patches on the seafloor and correspond to seafloor mounts such

as mud volcanoes or rocky hills. The hyperbolic facies is due to the steep slopes and the irregular bathymetry.

Manuscript under review for journal Solid Earth

Discussion started: 15 October 2018 © Author(s) 2018. CC BY 4.0 License.





Facies V and IV are also present forming lenses around the island of Sao-Tomé and Annobon. These features indicates some downslope sedimentary transfer from these islands. The limited area covered by these facies suggests short transport by sliding.



292293

294

295

296

297

298



290 5 Interpretation and discussion

291 5.1 Sedimentary processes along the fan

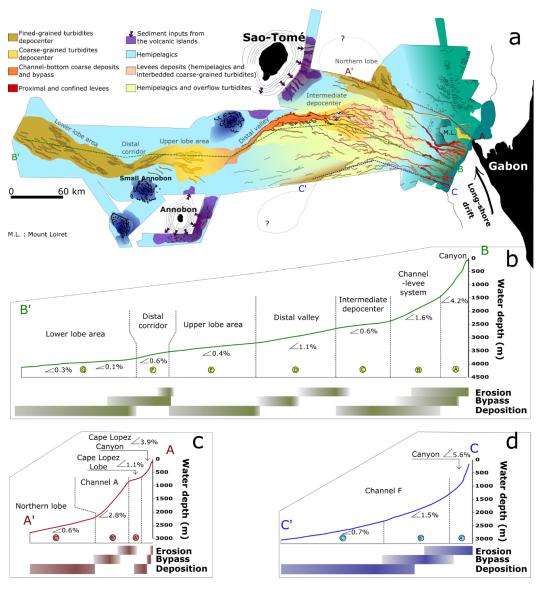


Fig. 9: a) Synthetic map showing the architecture and the recent sedimentary processes of the Ogooue Fan determined by imagery and echofacies mapping; b) c) and d) Longitudinal profiles from the bathymetric data along the central, northern and southern part of the Ogooue Fan. The differences in slope gradient along the transects are associated with the main sedimentary processes encountered along the slope.

The Ogooue turbidite system is a passive-margin delta-fed deep-sea turbidite system and correspond to a mature mud/sand-rich submarine fan according to the classification of (Reading and Richards, 1994). However, analysis of sub-surface data

Manuscript under review for journal Solid Earth

Discussion started: 15 October 2018 © Author(s) 2018. CC BY 4.0 License.



299



300 different domains of the margin, controlled mainly by the variations in the slope gradient and the presence of 301 seamounts(Fig. 9a). 302 Erosional processes seem to be predominant on the upper part of the slope as indicated by the presence of numerous straight 303 tributary canyons. Some of these canyons are deeply incised whereas others are much smaller. These characteristics can 304 indicate different ages for the canyons formations but also different types of formations processes. The morphology of the 305 smallest ones, which do not reach the shelf edge, indicates a formation by mass wasting and retrogressive erosion on the 306 continental slope, whereas the deep incision of the others can by due to erosion by turbidity currents sourced from the 307 continental shelf (Shepard, 1981). These two processes are not mutually exclusive and are probably contemporaneous 308 along the slope. 309 The transition from canyons to meandering channels with developed levees is related to a decrease in slope gradient. The 310 meandering channel-levees systems develops on a relative gentle slope from 1,500 to 2,200 m water depth. These channels 311 are mainly erosive on their central part while deposition occurs on their sides (Normark et al., 1993). The levees of the four 312 central channels (B, C, D and E in Fig. 2) show high reflectivity evidencing the occurrence of turbidite overflow processes. 313 The sinuosity of these channels is high in the upper segments and decreases westward (Fig. 5). Several studies have 314 documented that sinuosity of submarine channels increases with time (Babonneau et al., 2002; Deptuck et al., 2007, 2003; 315 Kolla, 2007; Peakall et al., 2000). The highly sinuous upper parts of the channels have consequently undergone a long 316 history whereas the distal straighter parts of the channels are in a more immature stage. Moreover, the height of the levees 317 and the depth of the channels both decrease in the lower parts of the system (Fig. 5). These morphological changes are due 318 to the slope that becomes gentler and progressively slows down the flow reducing its erosional power in the channel. 319 Simultaneously, deposition of fine particles by spilling of the upper part of the flow on the levees leads to a progressive 320 decrease of the fine-grained fraction transported by the channelized flows (Normark et al., 1993). 321 At 2,200 m water depth, the appearance of numerous erosional features such as isolated spoon-shaped scours, amalgamated 322 spoon-shaped scours erosional lineations and even secondary channel with tenuous surface expression are characteristic 323 of the channel lobe transition zone (Jegou et al., 2008; Kenyon et al., 1995; Mulder and Etienne, 2010; Wynn et al., 2007). 324 The appearance of these features correlates with a second abrupt decrease of the slope and with the transition from bedded-325 rough to rough echo-facies indicating a change in the sedimentary process. This area corresponds to an unchannelized 326 deposition area referred as the intermediate depocenter in Fig. 9 and covering area surface of ca. 4,250 km². However, the 327 low penetration of the 3.5 kHz echosounder and the limited number of seismic lines in this area does not allow to obtain 328 an more detailed interpretation of the sedimentary processes in this part of the system. 329 The presence of a steeper slope downslope the intermediate depocenter led to the incision of the distal valley, which acts 330 as an outlet channel for turbidity currents that are energetic enough to travel through the previous flatter depositional area 331 (Fig. 9b). The upstream part of the valley is multi-sourced and migrates upstream by retrogressive erosion whereas the 332 downstream part appears more stable with a straighter pathway and steeper flanks. The pathway of the valley seems to be 333 highly controlled by the topography of the seafloor. This large distal valley corresponds to a single feeding "source" for 334 the lower fan and, consequently, the final depositional area is located downstream the valley. At the outlet of the distal 335 valley, the echofacies allows to distinguish an area mainly characterized by rough echofacies (III) forming stacked lenses. 336 This area, referred as the upper lobe area in Fig. 9, constitutes the main lobe complex of the Ogooue Fan. According to the 337 seismic data, this lobes depositional area is ~ 100 km long, reaches ~ 40 km in width, spreads over 2,860 km² and reaches 338 up to 40 m in thickness. The transparent lenses are interpreted as lobe elements and seem to be bounded by erosive bases

(bathymetry, acoustic imagery and 3.5 kHz echo-characters) reveals a great variability of sediment processes in the

Manuscript under review for journal Solid Earth

Discussion started: 15 October 2018 © Author(s) 2018. CC BY 4.0 License.





339 (Mulder and Etienne, 2010). Some incisions are imaged at the surface of the lobes; two of them are visible in Fig. 8. The 340 area where incisions are present is interpreted as the channelized part of the lobe. This lobe area presents a gentle slope 341 oriented north-south, suggesting that topographic compensation would shift southward the future lobe elements. However, 342 the few numbers of seismic lines does not allow to precise the internal geometry and the timing of the construction of the 343 different lobes units. 344 This depositional area is however not the distalmost part of the Ogooue Fan. Indeed, west of this lobe area, traces of active 345 sedimentation are visible on the reflectivity map (Fig. 2). The backscatter data shows high-backscatter finger-shape 346 structures organized like veins of a leaf suggesting perennial pathways of gravity flows (Fig. 2b, detail A). These lineations 347 are concentrated in a narrow 20 km wide corridor just west of the lobe area and then form a wider area extending up to 348 550 km offshore the Ogooue delta. This part of the system follows the same scheme as the one previously described 349 between the intermediate depocenter and the upper lobe area (Fig. 9b). Indeed the corridor appears on a segment of steeper 350 slope just at the downslope end of the upper lobe area. This corridor, which disappears when the slope becomes gentler, 351 was certainly formed by the repeated spill-over of the fine-grained top of turbidity currents over the upper lobe area. This 352 architecture suggests that this corridor is dominated by sediment erosion and transport. On the last segment with a very 353 low slope gradient sediment deposition dominates. 354 On the northern part of the slope, the isolated system composed of the Cape Lopez Canyon, Cape Lopez lobe, channel A 355 and northern lobe follows the same scheme (Fig. 9c). Indeed, the two successive depositional areas are located on an area 356 with a low slope-gradient whereas the erosion and bypass dominates on segments of steep slope-gradient. 357 In the southern part of the fan, channel F transports sediments southward. At 2,200 m water depth, a transparent echofacies 358 appears associated with the pathway of this channel. This echofacies suggests that sediment transported by this channel 359 might be partly deposited in this area by turbidity current overflow. This channel might also be associated with a 360 depositional lobe; however, the area covered by the MOCOSED survey does not allow us to image it. 361 The Ogooue Fan presents a succession of depositional areas on segments with gentle slope (referred as 'steps' in (Smith, 362 2004)) and segments of steeper slope associated with erosion or bypass (Fig. 9). The depositional behavior in such system 363 is guided by an equilibrium profile of the system that creates preferential areas of sedimentation or erosion (Ferry et al., 364 2005). Erosion is favored where local gradient increases, the eroded sediments being delivered downstream resulting in a 365 local increase in sediment load (Gee and Gawthorpe, 2006). This kind of fan geometry is common along the West African 366 margin where abrupt changes in slope gradient and complex seafloor morphology are inherited from salt tectonic movement 367 (Ferry et al., 2005; Gee et al., 2007; Gee and Gawthorpe, 2006; Pirmez et al., 2000). Moreover, in the case of the modern 368 Ogooue Fan and unlike the Congo and Niger systems, the presence of several bathymetric highs including the volcanic 369 islands of the Cameroon Volcanic Line and the different mud volcanoes constitute additional constraints for the flows. 370 These bathymetric highs deviate the pathways of different channels of the system as well as the pathway of the distal valley 371 and create several downslope depositional lobes. Such features are similar to the morphology of the Northwest African 372 margin where the Madeira, the Canary and the Cape Verde islands create a complex slope morphology (Masson, 1994; 373 Wynn et al., 2002, 2000). This specific topography controls the distribution of sedimentary facies along the Moroccan and 374 Mauritanian margin and creates several interconnected depositional basins similarly to the different depositional areas of 375 the Ogooue Fan.

Manuscript under review for journal Solid Earth

Discussion started: 15 October 2018 © Author(s) 2018. CC BY 4.0 License.



376



5.2 Sedimentary facies distribution

377 The main sedimentary processes that are involved in the deposition of the Upper Quaternary sediment of the Ogooue 378 system are hemipelagic fall-out together with turbidity currents. Fine-grained pelagic/hemipelagic 'background' 379 sedimentation is dominant across a large area of the margin, particularly on the lower rise and the adjacent basin plains. 380 These sediments are then overprinted by downslope gravity flows such as turbidity currents. However, the previously 381 described fan organization implies a specific repartition of the sedimentary facies and sand distribution within the system 382 (Fig. 4). 383 Cores collected in the upslope area (KC18 and KC17) show mostly hemipelagic sediments with a very low proportion of 384 carbonate. This reflects significant detrital flux associated with proximity to the Ogooue platform and influences of the 385 Ogooue river plume. Core KC19 collected down the slope just at the transition from canyon to channel-levees complexes 386 show two several meters-thick sandy sequences corresponding to top-cut-out Bouma sequences (Ta) interbedded with the 387 upper slope hemipelagites. These sandy turbidites, which are the thickest sand beds recorded in all the cores (Fig. 4), 388 indicate the occurrence of high-density turbidity currents flowing down the canyons. The lack of the upper terms of the 389 turbidite is consistent with deposition in the canyon of coarse-grains located at the base of the turbidity currents, whilst the 390 finer upper part of the current is transported downstream or spills over the levees. Levee deposits have been sample by core 391 KC13, which shows numerous turbidites made up of centimeter-thick parallel or cross-bedded laminations of silt and fine 392 sands (Fig. 3). Unfortunately, no core has been collected directly in the intermediate depocenter. However, the rough 393 echofacies III found in this area associated with various erosional features suggest a high sand/shale ratio. 394 The distal valley certainly acts mainly as a conduit for the sediments, transporting them further downstream. However, 395 core KC14, collected on an internal terrace of the valley, shows that this valley is also an area of active sedimentation 396 notably due to down-flank sliding. The bottom of the valley could thus be composed of slump deposits and coarse-grained 397 sediments deposited by gravity flows. Downstream the distal valley, core KC11 show that coarse-grained turbidites are 398 deposited in the first part of the lobe area. The abrupt transitions between erosional/bypass and depositional behavior 399 observed notably at the mouth of the distal valley is the result of hydraulic jumps affecting flows when they become 400 unconfined between channel sides and spread laterally (Garcia and Parker, 1989; Komar, 1971). Core KC15, located in the 401 lower lobe area, is composed of very thin silty turbidites corresponding to the upper terms of the Bouma sequence 402 interbedded with hemipelagic deposits. The upper lobe area certainly acts as a trap for the basal sand-rich parts of gravity 403 flows. Consequently, only the upper part of the flows, which is composed of fine-grained sediments, travels beyond this 404 area. The observed facies spatial distribution suggests a filling of the successive depocenters with a downslope decrease of 405 the coarse-grained sediment proportion (Fig. 4). The same facies distribution can be observed in the northern system. 406 Indeed, no sandy turbidites are recorded in KC21, only fine-grained sedimentation, whereas the study of cores taken in the 407 Cape Lopez lobe shows the presence of numerous sandy turbidite (Biscara et al., 2011). The Northern lobe is thus fed by 408 the downslope spilling of suspended fines transported at the top of turbidity currents flowing through the Cape Lopez 409 Canyon. 410 Whatever the current pathways are, the deposited material has a continental origin as suggested by the abundance of quartz, 411 micas and plant debris in the coarse-grained fraction. The important proportion of planktic foraminifers in the coarse-412 grained fraction of turbidites located in the distal part of the system (core KC10- KC11- KC15) suggests that turbidity 413 currents previously eroded pelagic and hemipelagic deposits on the slopes located upflow where such deposits cover large 414 areas (Viana and Faugères, 1998). The presence of volcanoclastic debris in sandy layer found at the base of core KC01 415 suggests that sedimentary input may also come from the volcanic islands of Sao Tomé and Annobon. However, acoustic

Manuscript under review for journal Solid Earth

Discussion started: 15 October 2018 © Author(s) 2018. CC BY 4.0 License.



418

420

422

426

427

428

432

434

438

443

444

447

451



416 data indicate that these inputs are limited to the close vicinity of the Sao-Tomé and Annobon islands. On the contrary to

417 the model proposed by (Wynn et al., 2000) for the Northwest African slope, the volcanic islands and other seamounts

present on the Ogooue turbidite system act mainly as obstacles for the flow pathway but are not important sediment

suppliers for the deep-sea system.

5.3 Palaeoceanographic control on the fan activity

421 The results of Mignard et al. (2017) concerning the study of five cores located along the central part of the Ogooue fan

showed that the fluvial sediments fed this part of the system almost only during times of relative low sea-level. This eustatic

423 control on the turbidite activity (switch on/off behavior) is classical for mid and low latitude passive margin fans where

424 canyon heads are detached from terrestrial sediment sources (e.g. Mississippi Fan (Bouma et al., 1989), Amazon Fan (Flood

425 and Piper, 1997), Rhone Fan (Lombo Tombo et al., 2015), Indus Fan (Kolla and Coumes, 1987)). Conversely,

sedimentation during periods of relative high sea-level such as the Holocene, is dominated by hemipelagic to pelagic fall-

out with a low part of fine terrigenous particles. Therefore, all cores collected in the central part of the system are capped

by 8 to 20 cm of light-brown nannofossil ooze corresponding to Holocene hemipelagic deposits (Fig. 3).

429 However, the northern part of the system appears to have a different behavior. (Biscara et al., 2011)) showed that the Cape

430 Lopez lobe is currently recording both hemipelagic and turbidite sedimentation despite the present-day high sea-level. This

431 lobe is fed in sediment by the Cape Lopez Canyon, which incises the shelf up to the extremity of the Mandji Island (Biscara

et al., 2013). The deep incision of the continental shelf up to the coast combined with the longshore sediment transport

along the Mandji Island and the narrow shelf in this area (4 km wide) favor the capture of sediment by this canyon during

time of high sea-level (Biscara et al., 2013; Reyre, 1984). The northern lobe, which is directly connected to the Cape Lopez

435 lobe by Channel A, appears to be also fed by terrigenous sediments during the Holocene. Core KC21, located at the entrance

436 of the northern lobe, is entirely composed of facies 3, even for sediments deposited during MIS1 (Fig. 3).

437 In the Ogooue Fan system, the shelf width between the littoral area and the canyon heads is the main control factor on the

fan activity. During periods of relative low sea-level, the canyons of the central part of the system receive sediment from

439 the river system that extended across the subaerially exposed continental shelf. During periods of relative high sea-level,

440 river sediments are unable to reach the canyon heads south of the Manji Island and accumulate on the continental shelf

441 close to the Ogooue delta. However, part of these sediments mixed with sediments coming from the south Gabon margin

442 are drift-transported and contribute to supply the Cape Lopez canyon and consequently the Cape Lopez and Northern Lobe.

Due to their specific location and favorable hydrodynamic conditions on the shelf, sedimentation on the Cape Lopez and

the Northern lobes is active during relative sea-level highstands, on the contrary to the rest of the Ogooue Fan. This type

445 of supply is similar to the activity of the California margin where the La Jolla canyon is fed by drift-transported sediments

during highstand (Covault et al., 2011, 2007).

6 Conclusions

448 This study provides the first data on the morphology of the recent Ogooue deep-sea turbidite system and interpretations on

449 sedimentary processes occurring in this environment. The whole system is a mature, mud/sand rich submarine fan globally

450 organized upstream to downstream with canyons, then channel levee, then lobes. However, detailed study of acoustic data

proved that inherited paleo-topography and topographic features such as the Sao-Tomé and Annobon volcanic Islands and

452 other seamounts present in the area have significant effects on the distribution of sedimentary facies and morphological

Manuscript under review for journal Solid Earth

Discussion started: 15 October 2018 © Author(s) 2018. CC BY 4.0 License.





- elements of the system. The long-term interaction between gravity flows and the sea-floor topography have induced the construction of successive depocenters and bypass areas. The gravity flows modified the topography according to a
- 455 theoretical equilibrium profile, eroding the seafloor when slopes are steeper than the theoretical equilibrium profiles and
- 456 depositing sediments when slopes are gentler than the theoretical equilibrium profile. Three successive sediment
- 457 depocenters have thus been identified along a longitudinal profile. They are associated with three areas of low slope
- 458 gradient. The two first deposition areas the intermediate depocenter and the upper lobe area- recorded coarse-grained
- 459 sedimentation and are connected by a well-developed large distal valley measuring 100 km long. The distalmost depocenter
- 460 the lower lobe area received only the fine-grained portion of the sediment load that has bypassed the more proximal
- deposit areas. The presence on the slope of the Mount Loiret has caused the formation of an isolated system composed of
- the Cape Lopez canyon and lobe, which continues downstream by the Northern Lobe area.
- 463 The Ogooue Fan is currently in a low activity period since the recent Holocene rise of sea-level. Nowadays, the
- 464 sedimentation is mostly located on the Ogooue delta platform and on the upper slope. The turbidite system was most active
- during the last glacial lowstand. Nonetheless, the northern part of the system appears to have an asynchronous activity with
- 466 the rest of the fan as this part is fed by the drift-transported sediments during time of relative high sea-level when the
- activity in the rest of the system is shut-down.

468 7 Acknowledgments

- 469 We thank the SHOM (hydrological and oceanographic marine service) for the data, the 'ARTEMIS' technical platform for
- 470 radiocarbon age dating. We are also grateful to EPOC technicians and engineers: I. Billy, P. Lebleu, O. Ther and L.
- 471 Rossignol for the data acquisition.

473 **8 References**

- 474 Anka, Z., Séranne, M., Lopez, M., Scheck-Wenderoth, M., Savoye, B.: The long-term evolution of the Congo deep-sea 475 fan: A basin-wide view of the interaction between a giant submarine fan and a mature passive margin (ZaiAngo 476 project). Tectonophysics 470, 42–56. https://doi.org/10.1016/j.tecto.2008.04.009, 2009.
- Babonneau, N., Savoye, B., Cremer, M., Klein, B.: Morphology and architecture of the present canyon and channel system of the Zaire deep-sea fan. Mar. Pet. Geol. 19, 445–467. https://doi.org/10.1016/S0264-8172(02)00009-0, 2002.
- Biscara, L., Mulder, T., Hanquiez, V., Marieu, V., Crespin, J.-P., Braccini, E., Garlan, T.: Morphological evolution of Cap
 Lopez Canyon (Gabon): Illustration of lateral migration processes of a submarine canyon. Mar. Geol. 340, 49–
 56. https://doi.org/10.1016/j.margeo.2013.04.014, 2013.
- Biscara, L., Mulder, T., Martinez, P., Baudin, F., Etcheber, H., Jouanneau, J.-M., Garlan, T.: Transport of terrestrial organic matter in the Ogooué deep sea turbidite system (Gabon). Mar. Pet. Geol. 28, 1061–1072. https://doi.org/10.1016/j.marpetgeo.2010.12.002, 2011.
- Bouma, A.H., Coleman, J.M., Stelting, C.E., Kohl, B.: Influence of relative sea level changes on the construction of the Mississippi Fan. Geo-Mar. Lett. 9, 161–170. https://doi.org/10.1007/BF02431043, 1989.
- 487 Bourgoin, J., Reyre, D., Magloire, P., Krichewsky, M.: Les canyons sous-marins du cap Lopez (Gabon). Cah Ocean. 6, 372–387, 1963.
- Brownfield, M.E., Charpentier, R.R.: Geology and total petroleum systems of the West-Central Coastal Province (7203),
 West Africa. US Geol. Surv. Bull. 2207-B, 52, 2006.
- 491 Cameron, N.R., White, K.: Exploration Opportunities in Offshore Deepwater Africa. IBC 'Oil Gas Dev. West Afr. Lond. 492 UK, 1999.
- Covault, J.A., Normark, W.R., Romans, B.W., Graham, S.A.: Highstand fans in the California borderland: The overlooked
 deep-water depositional systems. Geology 35, 783. https://doi.org/10.1130/G23800A.1, 2007.

Manuscript under review for journal Solid Earth

Discussion started: 15 October 2018 © Author(s) 2018. CC BY 4.0 License.



499

505

506

507 508

509

513

514

515

522

523

524

525

526

535

544



- Covault, J.A., Romans, B.W., Graham, S.A., Fildani, A., Hilley, G.E.: Terrestrial source to deep-sea sink sediment budgets 496 at high and low sea levels: Insights from tectonically active Southern California. Geology 39, 619-622. 497 https://doi.org/10.1130/G31801.1, 2011.
- 498 Damuth, J.E.: Use of high-frequency (3.5–12 kHz) echograms in the study of near-bottom sedimentation processes in the deep-sea: a review. Mar. Geol. 38, 51-75, 1980.
- 500 Damuth, J.E.: Echo character of the western equatorial Atlantic floor and its relationship to the dispersal and distribution 501 of terrigenous sediments. Mar. Geol. 18, 17-45. https://doi.org/10.1016/0025-3227(75)90047-X, 1975.
- 502 Damuth, J.E., Hayes, D.E.: Echo character of the East Brazilian continental margin and its relationship to sedimentary 503 processes. Mar. Geol. 24, 73-95. https://doi.org/10.1016/0025-3227(77)90002-0, 1977. 504
 - Deptuck, M.E., Steffens, G.S., Barton, M., Pirmez, C.: Architecture and evolution of upper fan channel-belts on the Niger Delta slope and in the Arabian Sea. Mar. Pet. Geol. 20. 649-676. https://doi.org/10.1016/j.marpetgeo.2003.01.004, 2003.
 - Deptuck, M.E., Sylvester, Z., Pirmez, C., O'Byrne, C.: Migration-aggradation history and 3-D seismic geomorphology of submarine channels in the Pleistocene Benin-major Canyon, western Niger Delta slope. Mar. Pet. Geol. 24, 406-433. https://doi.org/10.1016/j.marpetgeo.2007.01.005, 2007.
- 510 Droz, L., Marsset, T., Ondras, H., Lopez, M., Savoye, B., Spy-Anderson, F.-L.: Architecture of an active mud-rich turbidite 511 system: The Zaire Fan (Congo-Angola margin southeast Atlantic): Results from ZaAngo 1 and 2 cruises. AAPG 512 Bull. 87, 1145-1168, 2003.
 - Droz, L., Rigaut, F., Cochonat, P., Tofani, R.: Morphology and recent evolution of the Zaire turbidite system (Gulf of 108. https://doi.org/10.1130/0016-Guinea). **GSA** Bull. 253-269. 7606(1996)108<0253:MAREOT>2.3.CO;2, 1996.
- 516 Ferry, J.-N., Mulder, T., Parize, O., Raillard, S.: Concept of equilibrium profile in deep-water turbidite system: effects of 517 local physiographic changes on the nature of sedimentary process and the geometries of deposits. Geol. Soc. Lond. 518 Spec. Publ. 244, 181–193. https://doi.org/10.1144/GSL.SP.2005.244.01.11, 2005.
- 519 Flood, R.D., Piper, D.J.W.: Amazon Fan sedimentation: the relationship to equatorial climate change, continental 520 denudation, and sea-level fluctuations., in: Flood, R.D., Piper, D.J.W., Klaus, A., Peterson, L.C. (Eds.), 521 Proceeding of the Ocean Drilling Program, Scientific Results. pp. 653-675, 1997.
 - Garcia, M., Parker, G.: Experiments on hydraulic jumps in turbidity currents near a canyon-fan transition. Science 245, 393–396. https://doi.org/10.1126/science.245.4916.393, 1989.
 - Gay, A., Lopez, M., Cochonat, P., Sultan, N., Cauquil, E., Brigaud, F.: Sinuous pockmark belt as indicator of a shallow buried turbiditic channel on the lower slope of the Congo basin, West African margin. Geol. Soc. Lond. Spec. Publ. 216, 173-189. https://doi.org/10.1144/GSL.SP.2003.216.01.12, 2003.
- 527 Gee, M.J.R., Gawthorpe, R.L.: Submarine channels controlled by salt tectonics: Examples from 3D seismic data offshore 528 Angola. Mar. Pet. Geol. 23, 443-458. https://doi.org/10.1016/j.marpetgeo.2006.01.002, 2006.
- 529 Gee, M.J.R., Gawthorpe, R.L., Bakke, K., Friedmann, S.J.: Seismic Geomorphology and Evolution of Submarine Channels 530 from the Angolan Continental Margin. J. Sediment. Res. 77, 433-446. https://doi.org/10.2110/jsr.2007.042, 2007.
- 531 Giresse, P.: Carte sédimentologique des fonds sous-marins du delta de l'Ogooué, 1969.
- Giresse, P., Odin, G.S.: Nature minéralogique et origine des glauconies du plateau continental du Gabon et du Congo. 532 533 Sedimentology 20, 457-488, 1973. 534
 - Guillou, R.: MOCOSED 2010 cruise, Pourquoi pas ? R/V. https://doi.org/10.17600/10030110, 2010.
- Hanquiez, V., Mulder, T., Lecroart, P., Gonthier, E., Marchès, E., Voisset, M.: High resolution seafloor images in the Gulf 536 of Cadiz, Iberian margin. Mar. Geol. 246, 42-59. https://doi.org/10.1016/j.margeo.2007.08.002, 2007.
- 537 Heezen, B.C., Menzies, R.J., Schneider, E.D., Ewing, W.M., Granelli, N.C.L.: Congo submarine canyon. AAPG Bull. 48, 538 1126-1149, 1964.
- 539 Jansen, J.H.F., Van Weering, T.C.E., Gieles, R., Van Iperen, J.: Middle and late Quaternary oceanography and climatology 540 of the Zaire-Congo fan and the adjacent eastern Angola Basin. Neth. J. Sea Res. 17, 201-249, 1984.
- 541 Jegou, I., Savoye, B., Pirmez, C., Droz, L.: Channel-mouth lobe complex of the recent Amazon Fan: The missing piece. 542 Mar. Geol. 252, 62-77. https://doi.org/10.1016/j.margeo.2008.03.004, 2008.
- 543 Kenyon, N.H., Millington, J., Droz, L., Ivanov, M.K.: Scour holes in a channel-lobe transition zone on the Rhône Cone, in: Atlas of Deep Water Environments. Springer, Dordrecht, pp. 212-215. https://doi.org/10.1007/978-94-011-1234-5_31, 1995.
- 546 Kolla, V.: A review of sinuous channel avulsion patterns in some major deep-sea fans and factors controlling them. Mar. 547 Pet. Geol. 24, 450-469. https://doi.org/10.1016/j.marpetgeo.2007.01.004, 2007.
- Kolla, V., Coumes, F.: Morphology, Internal Structure, Seismic Stratigraphy, and Sedimentation of Indus Fan. AAPG Bull. 548 549 71, 650-677, 1987.
- 550 Komar, P.D.: Hydraulic jumps in turbidity currents. Bull. Geol. Soc. Am. 82, 1477-1488. https://doi.org/10.1130/0016-551 7606(1971)82[1477:HJITC]2.0.CO;2, 1971.
- 552 Lerique, J., Barret, J., Walter, R.: Hydrographie, hydrologie, in: Géographie et cartographie du Gabon: atlas illustré. 553 EDICEF, Paris, pp. 14-17, 1983.

Manuscript under review for journal Solid Earth

Discussion started: 15 October 2018 © Author(s) 2018. CC BY 4.0 License.



557

558

559

560

561

562 563

564

565

566

567

568

573

574

575

582

583

585

586

587

588

589

590

591

592

593

594

595

596

597

598 599

600

601

602



- Lombo Tombo, S., Dennielou, B., Berné, S., Bassetti, M.-A., Toucanne, S., Jorry, S.J., Jouet, G., Fontanier, C.: Sea-level 555 control on turbidite activity in the Rhone canyon and the upper fan during the Last Glacial Maximum and Early 556 deglacial. Sediment. Geol. 323, 148-166. https://doi.org/10.1016/j.sedgeo.2015.04.009, 2015.
 - Loncke, L., Droz, L., Gaullier, V., Basile, C., Patriat, M., Roest, W.: Slope instabilities from echo-character mapping along the French Guiana transform margin and Demerara abyssal plain. Mar. Pet. Geol. 26, 711-723. https://doi.org/10.1016/j.marpetgeo.2008.02.010, 2009.
 - Lonergan, L., Jamin, N.H., Jackson, C.A.-L., Johnson, H.D.: U-shaped slope gully systems and sediment waves on the passive margin of Gabon (West Africa). Mar. Geol. 337, 80-97. https://doi.org/10.1016/j.margeo.2013.02.001,
 - Mahé, G., Lerique, J., Olivry, J.-C.: Le fleuve Ogooué au Gabon : reconstitution des débits manquants et mise en évidence de variations climatiques à l'équateur. Hydrol Cont. 5, 105-124, 1990.
 - Masson, D.G.: Late Quaternary turbidity current pathways to the Madeira Abyssal Plain and some constraints on turbidity current mechanisms. Basin Res. 6, 17-33. https://doi.org/10.1111/j.1365-2117.1994.tb00072.x, 1994.
 - Migeon, S., Weber, O., Faugeres, J.-C., Saint-Paul, J.: SCOPIX: a new X-ray imaging system for core analysis. Geo-Mar. Lett. 18, 251-255, 1998.
- 569 Mignard, S.L.-A., Mulder, T., Martinez, P., Charlier, K., Rossignol, L., Garlan, T.: Deep-sea terrigenous organic carbon 570 transfer and accumulation: Impact of sea-level variations and sedimentation processes off the Ogooue River 571 (Gabon). Mar. Pet. Geol. 85, 35–53. https://doi.org/10.1016/j.marpetgeo.2017.04.009, 2017. 572
 - Mougamba, R.: Chronologie et architechture des systems turbiditiquess Cénozoïques du Prisme sédimentaire de l'Ogooué (Marge Nord-Gabon). Université de Lille, Lille, 1999.
 - Mouscardes, **CONGO** Beautemps-Beaupré http://campagnes.flotteoceanographique.fr/campagnes/5090050/fr/, 2005.
- 576 Mulder, T., Etienne, S.: Lobes in deep-sea turbidite systems: State of the art. Sediment. Geol. 229, 75-80. 577 https://doi.org/10.1016/j.sedgeo.2010.06.011, 2010.
- 578 Normark, W.R., Damuth, J.E.: Sedimentary facies and associated depositional elements of the Amazon Fan, Proceedings 579 of the Ocean Drilling Program. Ocean Drilling Program. https://doi.org/10.2973/odp.proc.sr.155.1997, 1997.
- 580 Normark, W.R., Posamentier, H., Mutti, E.: Turbidite systems: State of the art and future directions. Rev. Geophys. 31, 581 91-116. https://doi.org/10.1029/93RG02832, 1993.
 - Olausson, E.: Oxygen and carbon isotope analyses of a late quaternary core in the Zaire (Congo) fan. Neth. J. Sea Res. 17, 276-279. https://doi.org/10.1016/0077-7579(84)90050-4, 1984.
- 584 Peakall, J., McCaffrey, B., Kneller, B.: A process model for the evolution, morphology, and architecture of sinuous submarine channels. J. Sediment. Res. 70, 434-448, 2000.
 - Pickering, K., Stow, D., Watson, M., Hiscott, R.: Deep-water facies, processes and models: a review and classification scheme for modern and ancient sediments. Earth Sci. Rev. 23, 75-174. https://doi.org/10.1016/0012-8252(86)90001-2, 1986.
 - Pilcher, R., Argent, J.: Mega-pockmarks and linear pockmark trains on the West African continental margin. Mar. Geol. 244, 15-32. https://doi.org/10.1016/j.margeo.2007.05.002, 2007.
 - Pirmez, C., Beaubouef, R.T., Friedmann, S.J., Mohrig, D.C.: Equilibrium Profile and Baselevel in Submarine Channels: Examples from Late Pleistocene Systems and Implications for the Architecture of Deepwater Reservoirs, in: Weimer, P. (Ed.), Deep-Water Reservoirs of the World. https://doi.org/10.5724/gcs.00.20, 2000.
 - Reading, H.G., Richards, M.: Turbidite systems in deep-water basin margins classified by grain size and feeder system. AAPG Bull. 78, 792-822, 1994.
 - Reyre, D.: Evolution géologique et caractères pétroliers d'une marge passive: cas du bassin du Bas Congo-Gabon. Bull. Cent. Rech. Explor. Prod. Elf Aquitaine 8, 303-332, 1984.
 - Séranne, M., Abeigne, C.-R.N.: Oligocene to Holocene sediment drifts and bottom currents on the slope of Gabon continental margin (west Africa): Consequences for sedimentation and southeast Atlantic upwelling. Sediment. Geol. 128, 179-199, 1999.
 - Séranne, M., Anka, Z.: South Atlantic continental margins of Africa: A comparison of the tectonic vs climate interplay on the evolution of equatorial west Africa and SW Africa margins. J. Afr. Earth Sci. 43, 283-300. https://doi.org/10.1016/j.jafrearsci.2005.07.010, 2005.
- 604 Séranne, M., Bruguier, O., Moussavou, M.: U-Pb single zircon grain dating of Present fluvial and Cenozoic aeolian 605 sediments from Gabon: consequences on sediment provenance, reworking, and erosion processes on the equatorial 606 West African margin. Bull. Société Géologique Fr. 179, 29-40, 2008.
- 607 F.P.: Submarine Canyons: Multiple Causes and Long-Time Persistence. AAPG Bull. 65. 608 https://doi.org/10.1306/03B59459-16D1-11D7-8645000102C1865D, 1981.
- 609 Smith, R.: Silled sub-basins to connected tortuous corridors: sediment distribution systems on topographically complex 610 sub-aqueous slopes. Geol. Soc. Lond. Spec. Publ. 222, 23-43. https://doi.org/10.1144/GSL.SP.2004.222.01.03, 2004. 611
- 612 Stow, D.A.V., Piper, D.J.W.: Deep-water fine-grained sediments: facies models. Geol. Soc. Lond. Spec. Publ. 15, 611-613 646. https://doi.org/10.1144/GSL.SP.1984.015.01.38, 1984.

Manuscript under review for journal Solid Earth

Discussion started: 15 October 2018 © Author(s) 2018. CC BY 4.0 License.



621

622

623

624 625

626

627

630

631

632

633

634



- Syvitski, J.P.M., Vörösmarty, C.J., Kettner, A.J., Green, P.: Impact of Humans on the Flux of Terrestrial Sediment to the
 Global Coastal Ocean. Science 308, 376–380. https://doi.org/10.1126/science.1109454, 2005.
- Unterseh, S.: Cartographie et caractérisation du fond marin par sondeur multifaisceaux. Vandoeuvre-les-Nancy, INPL,
 1999.
- Viana, A.R., Faugères, J.-C.: Upper slope sand deposits: the example of Campos Basin, a latest Pleistocene-Holocene record of the interaction between alongslope and downslope currents. Geol. Soc. Spec. Publ. 129, 287–316. https://doi.org/10.1144/GSL.SP.1998.129.01.18, 1998.
 - Volat, J.-L., Pastouret, L., Vergnaud-Grazzini, C.: Dissolution and carbonate fluctuations in Pleistocene deep-sea cores: A review. Mar. Geol. 34, 1–28. https://doi.org/10.1016/0025-3227(80)90138-3, 1980.
 - Weering, T.C.E. van, Iperen, J. van: Fine-grained sediments of the Zaire deep-sea fan, southern Atlantic Ocean. Geol. Soc. Lond. Spec. Publ. 15, 95–113. https://doi.org/10.1144/GSL.SP.1984.015.01.06, 1984.
 - Wonham, J., Jayr, S., Mougamba, R., Chuilon, P.: 3D sedimentary evolution of a canyon fill (Lower Miocene-age) from the Mandorove Formation, offshore Gabon. Mar. Pet. Geol. 17, 175–197. https://doi.org/10.1016/S0264-8172(99)00033-1, 2000.
- Wynn, R.B., Cronin, B.T., Peakall, J.: Sinuous deep-water channels: Genesis, geometry and architecture. Mar. Pet. Geol.
 24, 341–387. https://doi.org/10.1016/j.marpetgeo.2007.06.001, 2007.
 - Wynn, R.B., Masson, D.G., Stow, D.A., Weaver, P.P.: The Northwest African slope apron: a modern analogue for deepwater systems with complex seafloor topography. Mar. Pet. Geol. 17, 253–265. https://doi.org/10.1016/S0264-8172(99)00014-8, 2000.
 - Wynn, R.B., Weaver, P.P.E., Masson, D.G., Stow, D.A.V.: Turbidite depositional architecture across three interconnected deep-water basins on the north-west African margin. Sedimentology 49, 669–695. https://doi.org/10.1046/j.1365-3091.2002.00471.x, 2002.
- Zachariasse, W.J., Schmidt, R.R., Van Leeuwen, R.J.W.: Distribution of Foraminifera and calcareous nannoplankton in
 Quaternary sediments of the eastern Angola Basin in response to climatic and oceanic fluctuations. Neth. J. Sea
 Res. 17, 250–275, 1984.